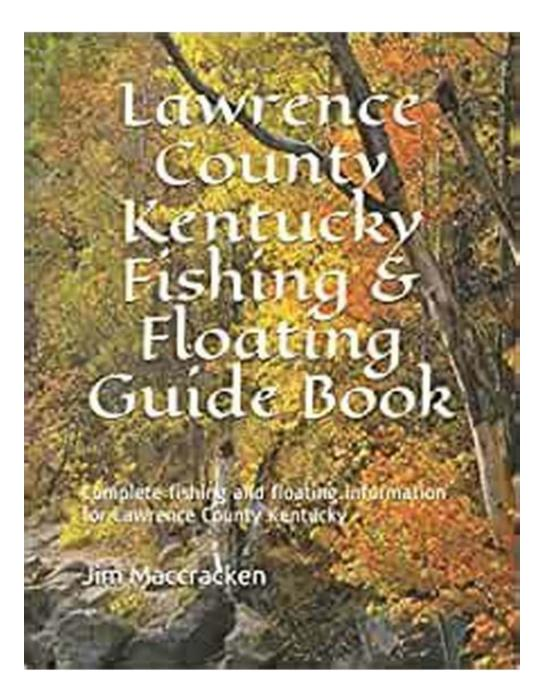
The Ultimate Lawrence County Kentucky Fishing Floating Guide: Discover the Hidden Gems of the Bluegrass State




Nestled in the heart of the Bluegrass State, Lawrence County in Kentucky is a hidden paradise for fishing enthusiasts and outdoor adventurers. Renowned for its abundant lakes, rivers, and creeks, this county offers an unparalleled fishing experience. Whether you are a novice angler or an experienced fisherman, the opportunities for fishing and floating in Lawrence County are endless.

1. Fishing in Lawrence County Kentucky

Catch a Variety of Fish Species

The diverse waterways of Lawrence County are home to numerous fish species, making it a dream destination for anglers seeking a variety of catches. You can reel in largemouth bass, smallmouth bass, crappie, bluegill, catfish, and muskie, among others. With such diverse options, there is always something exciting waiting for you on the end of your line.



Lawrence County Kentucky Fishing & Floating Guide Book: Complete fishing and floating information for Lawrence County Kentucky (Kentucky Fishing & Floating Guide Books 3)

by Jim Maccracken (Kindle Edition)

★★★★ 4.7 out of 5

Language : English

File size : 68148 KB

Text-to-Speech : Enabled

Screen Reader : Supported

Enhanced typesetting : Enabled

Word Wise : Enabled

Print length : 337 pages



Lawrence County boasts several picturesque lakes and rivers, offering anglers various environments to satisfy their fishing desires. Yatesville Lake, situated within Yatesville Lake State Park, covers 2,300 acres and is a popular destination for fishing tournaments. Other notable fishing spots include Levisa Fork, Tug Fork, and the Big Sandy River. These waterways are known for their scenic beauty and excellent fishing opportunities.

Experience Year-Round Fishing

One of the advantages of fishing in Lawrence County is the opportunity to fish year-round. Kentucky experiences mild winters, allowing anglers to indulge in their favorite hobby throughout the year. Whether you prefer ice fishing in the colder months or casting your line under the warm summer sun, Lawrence County has it all.

2. Floating in Lawrence County Kentucky

Discover the Thrill of Floating

While fishing is undoubtedly a highlight in Lawrence County, floating is another popular activity that offers a unique perspective of the stunning scenery. Floating down the calm waters of the county's rivers and creeks allows you to immerse yourself in nature and experience a sense of tranquility like no other. Whether you choose a leisurely float or an adventurous canoeing or kayaking trip, Lawrence County provides an unforgettable floating experience.

Explore Popular Float Routes

Lawrence County offers several popular float routes, each providing a different experience. The Levisa Fork and the Tug Fork are two of the most frequented float routes, both encompassing beautiful landscapes and peaceful surroundings.

These routes are suitable for all skill levels, making them perfect for families, friends, or solo adventurers.

Prepare for a Day of Floating

Before embarking on your floating journey, take the necessary precautions to ensure a safe and enjoyable experience. Be sure to bring your own inflatable tubes, canoes, or kayaks, as rentals may not always be available in the area. It is also essential to pack snacks, water, sunscreen, and insect repellent. Don't forget to check the weather forecast and inform someone about your planned route and estimated time of return.

3. Top Tips for Fishing and Floating in Lawrence County Obtain a Fishing License

Before casting your line in Lawrence County's waters, make sure to obtain a valid Kentucky fishing license. Licenses are easily accessible online or at local retailers. It is essential to familiarize yourself with the fishing regulations and requirements to ensure you are fishing within the legal limits.

Research and Plan Ahead

Prior to your trip, conduct thorough research on the fishing and floating opportunities in Lawrence County. Utilize local fishing forums and guidebooks to learn about the best spots, techniques, and bait to use. Plan your itinerary accordingly, taking into account the accessibility of fishing spots and ideal floating routes.

Respect the Environment


As an angler or floater, it is crucial to preserve the natural beauty of Lawrence County. Respect the environment by properly disposing of trash and refraining

from damaging or littering the waterways. Promote sustainable fishing practices, such as practicing catch and release, to maintain the fish populations for future generations.

Be Prepared for Changing Conditions

Kentucky's weather can be unpredictable, so always be prepared for changing conditions. Pack appropriate clothing, including rain gear, to ensure your comfort and safety. Familiarize yourself with the signs of hypothermia or heat-related illnesses, and take necessary precautions to prevent them.

Lawrence County, Kentucky, is a hidden gem for fishing and floating enthusiasts. With its diverse fish species, picturesque lakes and rivers, and opportunities for year-round fishing, it is a dream destination for anglers of all levels. The thrill of floating down the county's tranquil waterways is an experience not to be missed. By following the top tips and respecting the environment, you can make the most of your Lawrence County fishing and floating adventure. So, pack your gear and get ready to discover the natural wonders of the Bluegrass State!



Lawrence County Kentucky Fishing & Floating
Guide Book: Complete fishing and floating
information for Lawrence County Kentucky
(Kentucky Fishing & Floating Guide Books 3)

by Jim Maccracken (Kindle Edition)

★★★★★★ 4.7 out of 5
Language : English
File size : 68148 KB
Text-to-Speech : Enabled
Screen Reader : Supported
Enhanced typesetting : Enabled

Word Wise : Enabled
Print length : 337 pages



Lawrence County Kentucky Fishing & Floating Guide Book

Over 300 full 8 ½ x 11 sized pages of information with maps and aerial photographs available. Fishing information is included for ALL of the county's public ponds and lakes, listing types of fish for each pond or lake, average sizes, and exact locations with GPS coordinates and directions. Also included is fishing information for most of the streams and rivers including access points and public areas with road contact and crossing points and also includes fish types and average sizes.

AND includes 12 FULL SIZE U.S.G.S Topographical Maps worth over \$150.00 if you had to buy them.

Contains complete information on

Bear Creek

Big Sandy River

Big Sandy River Lavisa Fork

Big Sandy River Tug Fork

Blaine Creek

Blaine Creek Cat Fork

Bolts Fork

Brushy Creek


Georges Creeks

Hood Creek

Little Sandy River East Fork


Lower Laurel Creek
Rock Castle Creek
Upper Laurel Creek
Yatesville Lake

(F) means floatable stream or river




Unlock the Secrets of Will County Illinois Fishing: The Ultimate Floating Guide!

Experience the Thrill of Fishing in Will County, Illinois Will County, located in Illinois, is a hidden gem for all fishing enthusiasts. With its pristine lakes, serene...



Discover the Ultimate Fishing and Floating Guide for Wood County, Ohio!

Wood County, Ohio, offers a diverse range of fishing and floating opportunities for outdoor enthusiasts. With its scenic rivers, lakes, and reservoirs, the...




The Ultimate Lawrence County Kentucky Fishing Floating Guide: Discover the Hidden Gems of the Bluegrass State

Nestled in the heart of the Bluegrass State, Lawrence County in Kentucky is a hidden paradise for fishing enthusiasts and outdoor adventurers. Renowned for its abundant...




Unveiling the Insane Race Walking Record Achieved in June 2019: 885 Kilometers!

About Race Walking Have you ever wondered what race walking is all about? Known as an Olympic event, race walking is a distinctive track and field discipline where...




Uncover the Best Fishing and Floating Spots in Grundy County Illinois: Your Ultimate Guide

About Grundy County Illinois Located in the heart of the Midwest, Grundy County in Illinois offers a haven for fishing and floating enthusiasts seeking pristine waters and...




Discover the Ultimate Guide to Fishing and Floating in Brown County, Illinois

About Brown County, Illinois Brown County, Illinois, also known as the "Gateway to the Illinois River," is a hidden gem for fishing and floating enthusiasts. Nestled in the...



Discover the Ultimate Fishing and Floating Guide in Garfield County Colorado

Garfield County, Colorado, is a hidden gem for fishing and floating enthusiasts. With its pristine lakes, rivers, and streams, this county offers endless opportunities to...



The Ultimate Adventure Dive Logbook: Dive into the Deep Blue like Never Before!

Exploring the enchanting depths of the ocean is an experience like no other. The world beneath the surface is teeming with vibrant marine life, stunning coral reefs, and...